


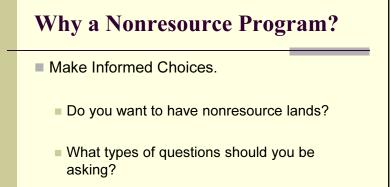
Agricultural Lands Protection

- Large minimum parcel sizes.
- Nonfarm uses discouraged.

Different Characteristics

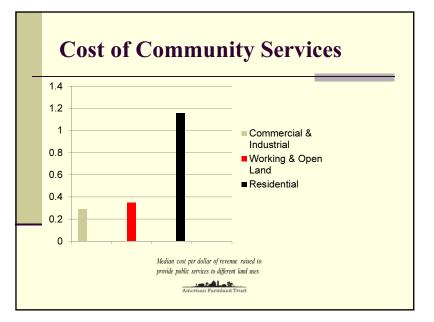
Exception Areas	Nonresources Lands			
Existing settlement pattern.	No existing settlement pattern.			
Function as a rural residential neighborhood.	No existing settlement pattern.			
Some infrastructure and facilities generally present.	No existing settlement pattern.			
OAR 660-004-0040 applies.	OAR 660-004-0040 does not apply.			





What do you want to accomplish?





Existing Communities

 Table 4.2.3 - Coordinated Population Forecast 2000 to 2025, Including La Pine

 Source: 2004 Coordinated Population Forecast for Deschutes County – updated 2009

Year	Bend UGB	Redmond UGB	Sisters UGB	La Pine UGB	Unincorporated County	Total County
2000	52,800	15,505	975	-	47,320	116,600
2005	69,004	19,249	1,768	-	53,032	143,053
2010	81,242	23,897	2,306	1,697	57,430	166,572
2015	91,158	29,667	2,694	1,892	64,032	189,443
2020	100,646	36,831	3,166	2,110	71,392	214,145
2025	109,389	45,724	3,747	2,352	79,599	240,811



- Be thoughtful Doesn't have to mean just more rural residential.
- Be creative Consider how other policy or program objectives may be advanced.
- Help us think of a better name.

12/17/2013

